

SITE MARKER PILOT OCTOBER 2010

22 sites on the NYC Green Map along 14th Street in Manhattan Markers designed by Green Mapmakers in 8 countries

Conducted by Green Map System during the Art in Odd Places Festival Vote at GreenMap.org/testmark



Curly's Vegetarian Lunch

By Gautam Naidu, Kolkata India 328 East 14th Street #B





Metro Bikes


By André Guilherme, 5 Elementos Brazil At the southside 14th St between Avenues 1 and 2





I4th Street Y

By Cindy Kohtala, Kavita Gonsalves and Vijeta Ahuja, Helsinki Finland 344 East 14th Street





Tifereth Israel Synagogue

By Té Baybute, Green Map System, NYC 334 East 14th Street





3rd Avenue L Station

By Té Baybute, Green Map System, NYC At the corner of 3rd Ave and 14th Street





Union Square Park

By Té Baybute, Green Map System, NYC On 14th Street Between Broadway and Park Ave South





Whole Foods

By Boram Park, Seoul South Korea 4 Union Square South





Lush

By Yuh-Hwan Lin, Society of Wilderness Taiwan


7 East 14th Street





The New School

By Jenna Giambalvo, Hoboken New Jersey USA At the corner of 14th Street 5th Avenue





Lighting and Beyond

By Té Baybute, Green Map System, NYC 35 West 14th Street





Gusto Organics


By Elanto Wijoyono, Jogjakarta Indonesia 14th Street and 9th Avenue





YMCA McBurney Branch

By Té Baybute, Green Map System, NYC 125 West 14th Street





The Salvation Army

By Cindy Kohtala, Kavita Gonsalves and Vijeta Ahuja, Helsinki Finland 132 West 14th Street





Irving Farm Coffee

By Yuh-Hwan Lin, Society of Wilderness Taiwan At the corner of 14th St and 7th Ave





Pratt Institute

By Gautam Naidu, Kolkata India 144 West 14th Street





Rags-A-GoGoVintage Clothing

By Barbara Hardy & Rick Loduha, Hancock, Michigan USA 218 West 14th Street #A

Rags-A-GoGo Vintage Clothing





8th Avenue Bike Lane

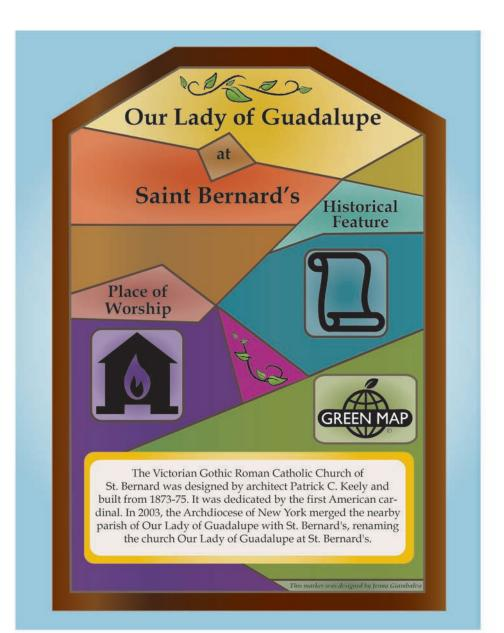
By Ana Mestre, Lisbon Portugal At the corner of 8th Avenue and 14th St





Our Lady of Guadalupe


By Jenna Giambalvo, New Jersey USA 328 West 14th Street





Chelsea Triangle

By Elanto Wijoyono, Jogjakarta Indonesia 14th Street and 9th Avenue





The High Line

By Ana Mestre, Lisbon Portugal At the corner of 10th Avenue and 14th St





14th Street Park

By André Guilherme, 5 Elementos Brazil At the corner of 10th Avenue and 14th St

14th Street Park

This site is on the GRENMAP OpenGreenMap.org/nyc



This marker was designed by

André Guilherme - Brazil

André Guilherme, mapmaker Sorocaba Brasil GM Sorocaba / São Paulo / Brasil



Hudson River Greenway

By Té Baybute, Green Map System, NYC At 14th Street and The West Side Highway

